





## Appendix 3 – Enlarged Maps

- Figure 2: Ōmokoroa Plan Change Area
- Figure 3: Te Puke Plan Change Area
- Figure 21: Ōmokoroa Proposed Active Reserve and Indicative Neighbourhood Reserve Locations
- Figure 26: Land Uses In and Surrounding Te Puke



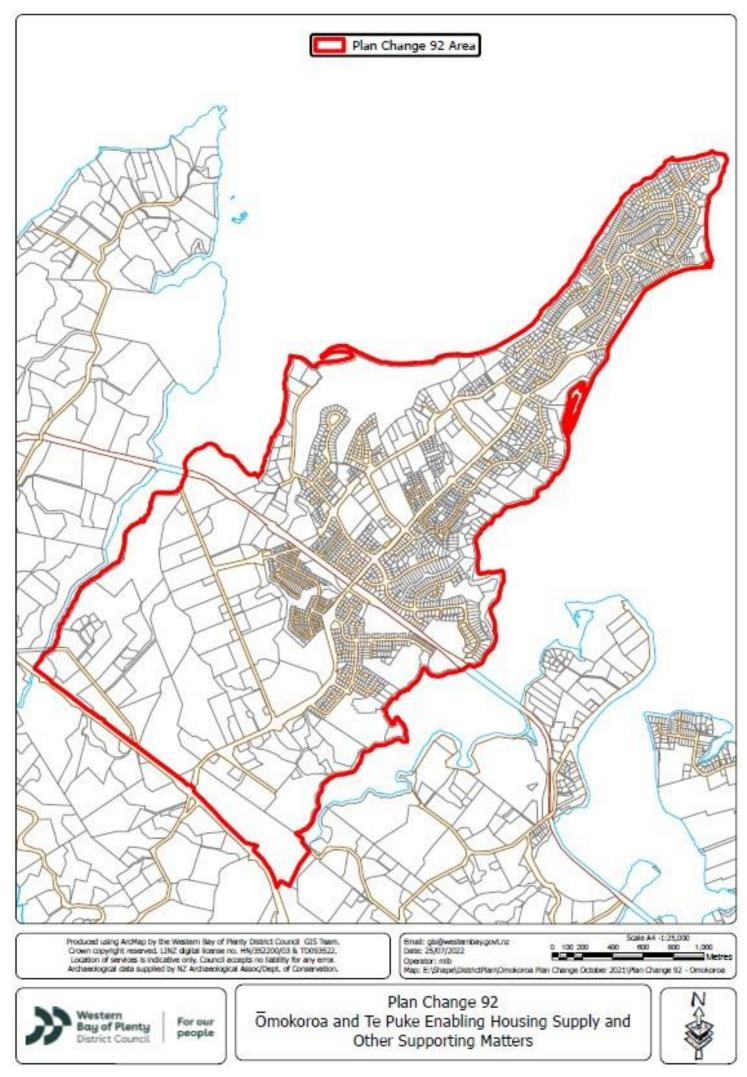


Figure 2 Enlarged Map Omokoroa Plan Change area

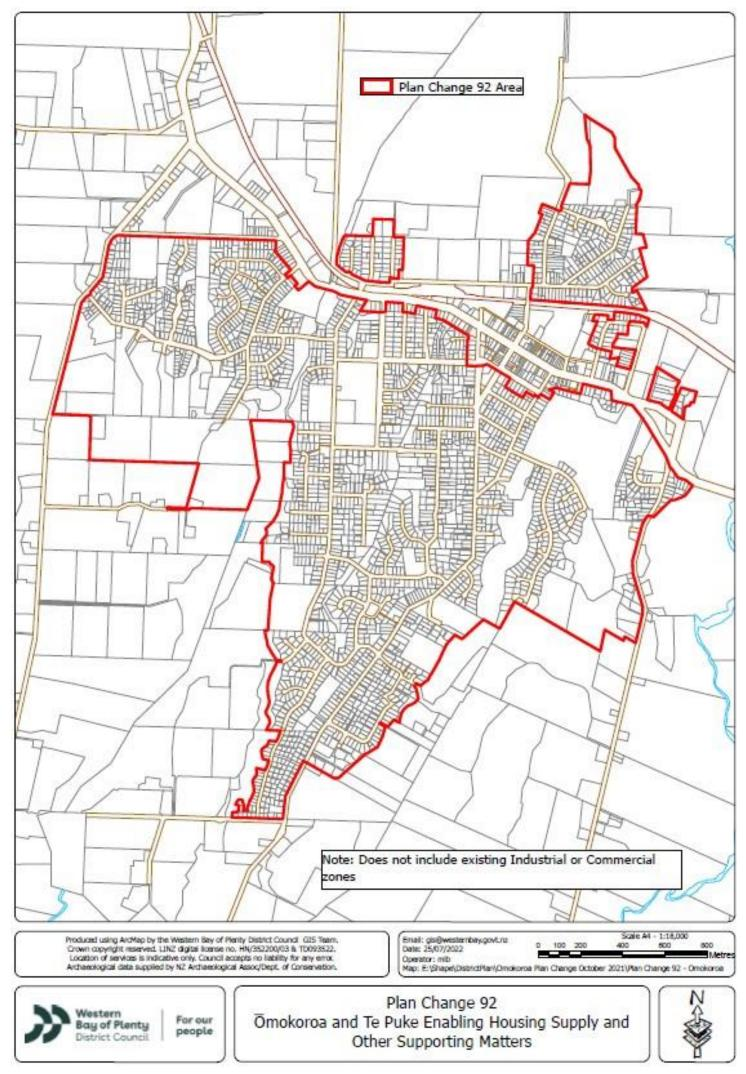


Figure 3 Te Puke Plan Change Area

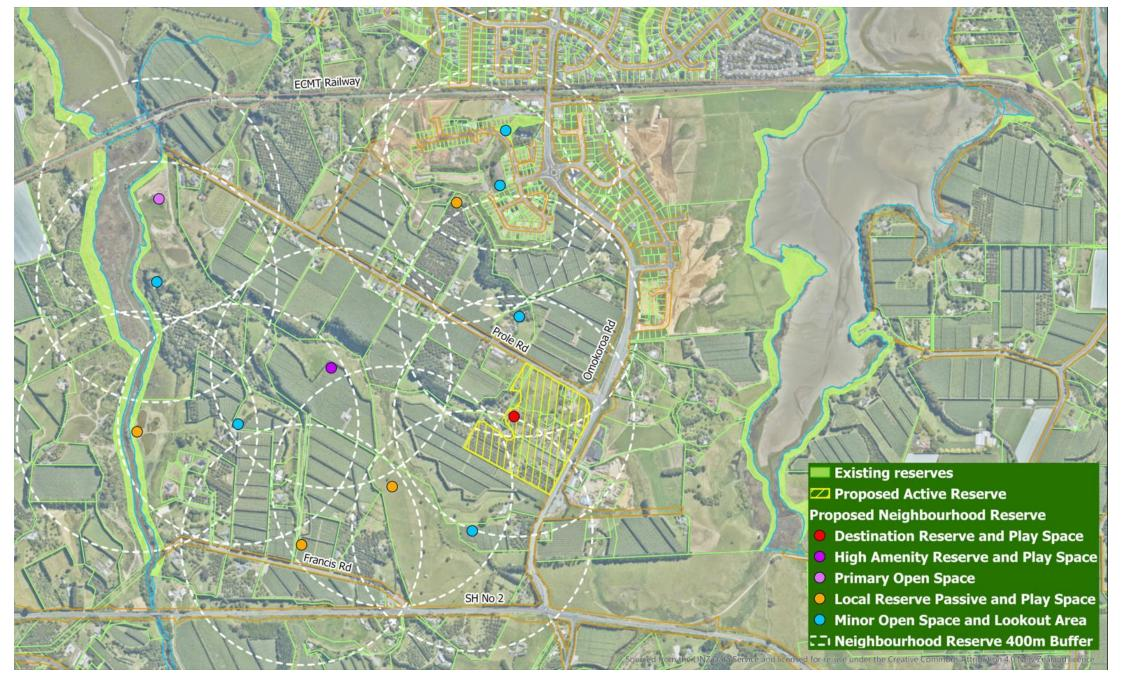


Figure 21 Omokoroa proposed active reserve and indicative neighbourhood reserve locations

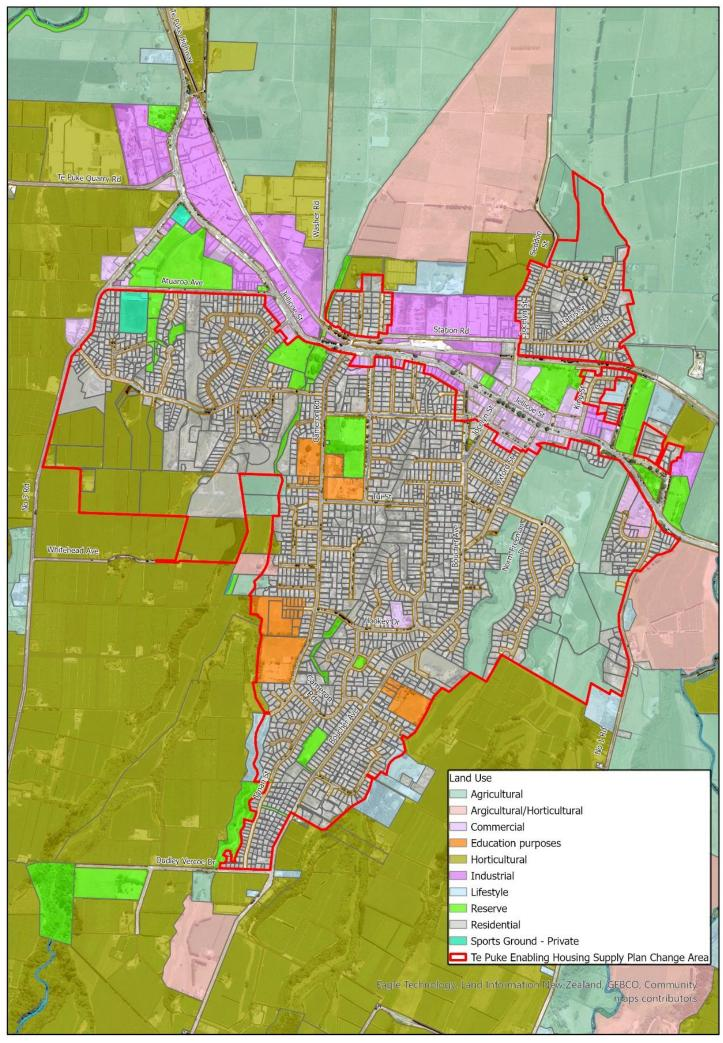


Figure 26: Land uses in and surrounding Te Puke