- From Industrial to Natural Open Space
  - 💋 From Medium Density Residential to Natural Open Space
- 💋 From Natural Open Space to Commercial
- 💋 From Natural Open Space to Medium Density Residential

42A

- From Natural Open Space to Industrial
- 💋 From Natural Open Space to Rural Residential
- From Rural Residential to Natural Open Space

42B

- Plan Change 92 Zones
- Commercial
  - Industrial
  - Medium Density Residential
- 🔜 Rural
- Rural Residential
- Natural Open Space

Eagle Technology, Land Information New Zealand, GEBCO, Community maps contributors

42

Produced using ArcMap by the Western Bay of Plenty District Council GIS Team. Crown copyright reserved. LINZ digital license no. HN/352200/03 & TD093522. Location of services is indicative only. Council accepts no liability for any error. Archaeological data supplied by NZ Archaeological Assoc/Dept. of Conservation.

 Email: gis@westernbay.govt.nz
 0
 5
 10
 20
 30
 40
 50

 Date: 11/08/2023
 0
 5
 10
 20
 30
 40
 50

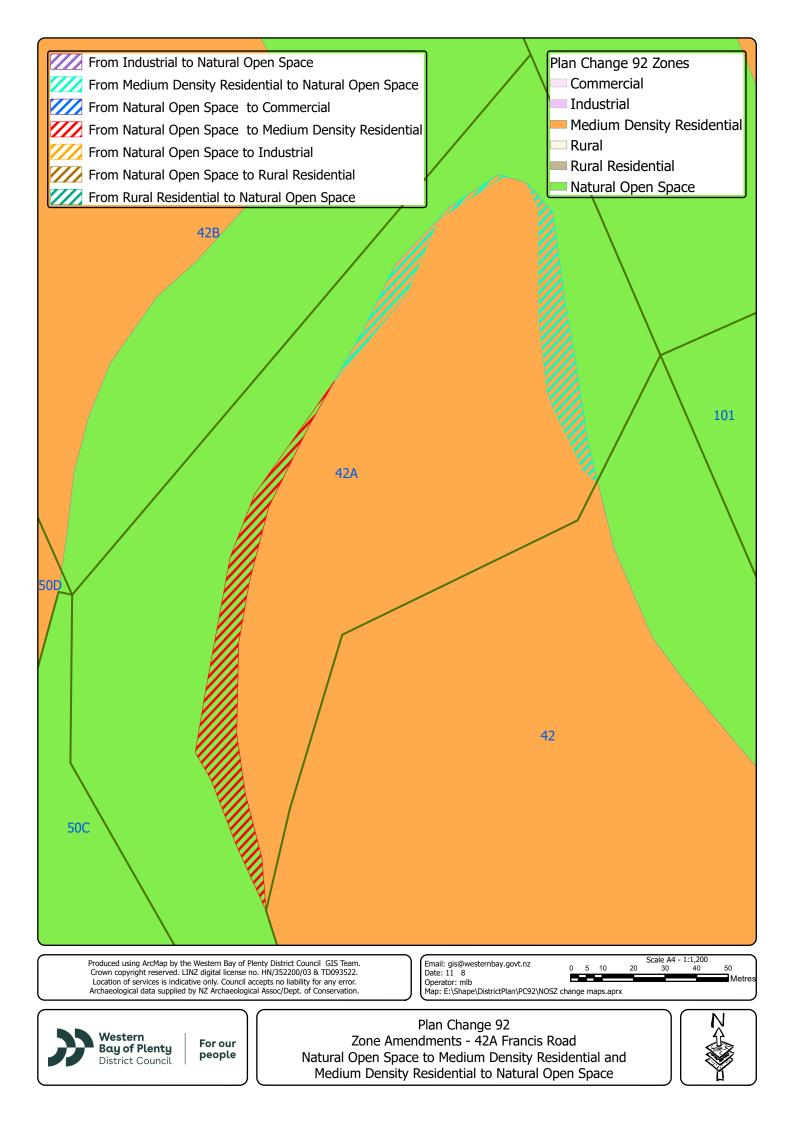
 Operator: mlb
 0
 5
 10
 20
 30
 40
 50

 Map: E:\Shape\DistrictPlan\PC92\NOSZ change maps.aprx
 0
 5
 10
 10
 10
 10



Plan Change 92 Zone Amendments - 42A Francis Road Natural Open Space to Medium Density Residential and Medium Density Residential to Natural Open Space





## Zone Amendments

- From Industrial to Natural Open Space
- 🔀 From Medium Density Residential to Natural Open Space
- From Natural Open Space to Commercial
- 💋 From Natural Open Space to Industrial
- 💋 From Natural Open Space to Rural Residential
- Z From Natural Open Space to Medium Density Residential
- From Rural Residential to Natural Open Space



- Commercial
- Industrial
- Medium Density Residential
- Rural
- Rural Residential
- Natural Open Space

149

133

Produced using ArcMap by the Western Bay of Plenty District Council GIS Team. Crown copyright reserved. LINZ digital license no. HN/352200/03 & TD093522. Location of services is indicative only. Council accepts no liability for any error. Archaeological data supplied by NZ Archaeological Assoc/Dept. of Conservation.

50D



Eagle Technology, Land Information New Zealand, GEBCO, Community

50



Plan Change 92 Zone Amendment - 42B Francis Road Natural Open Space to Rural Residential

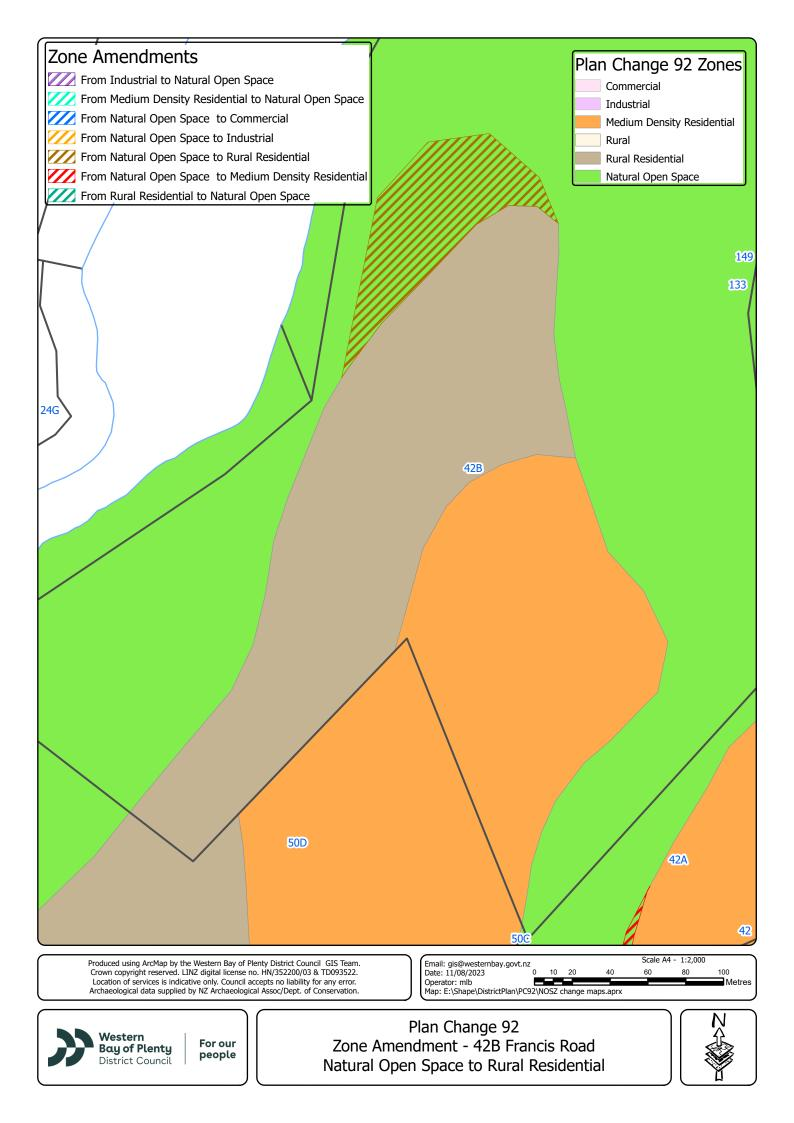
42B



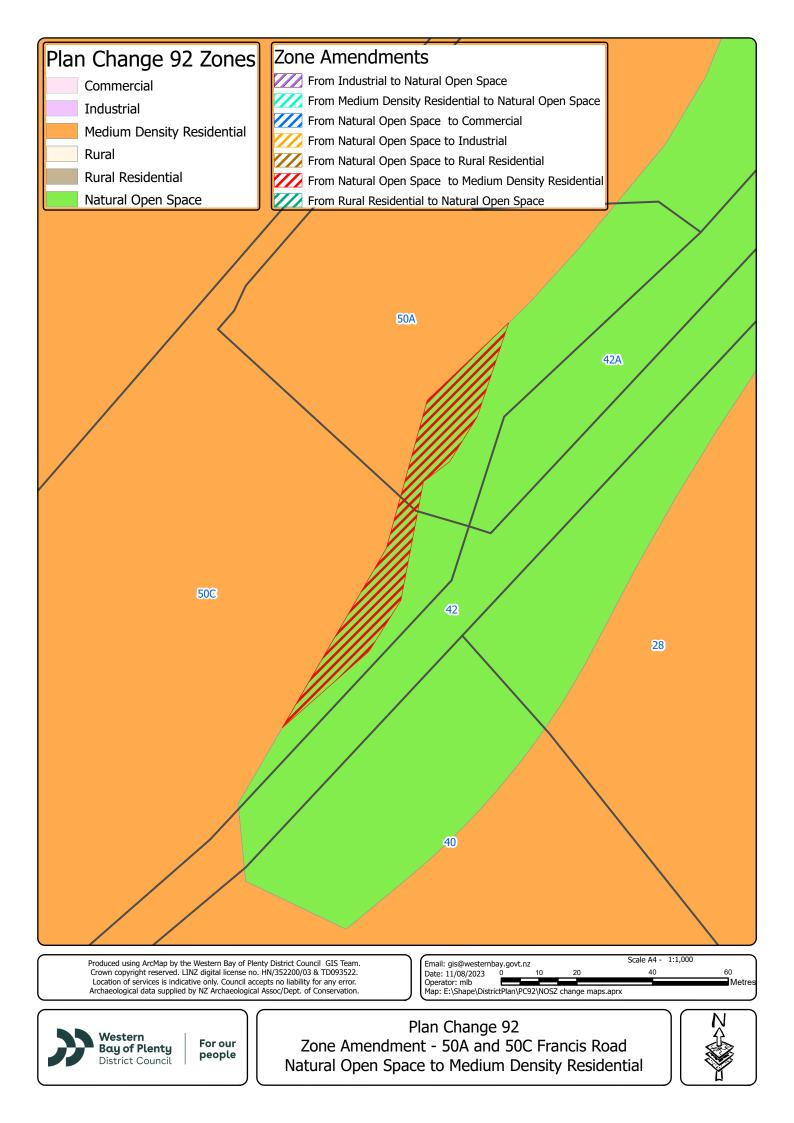
42

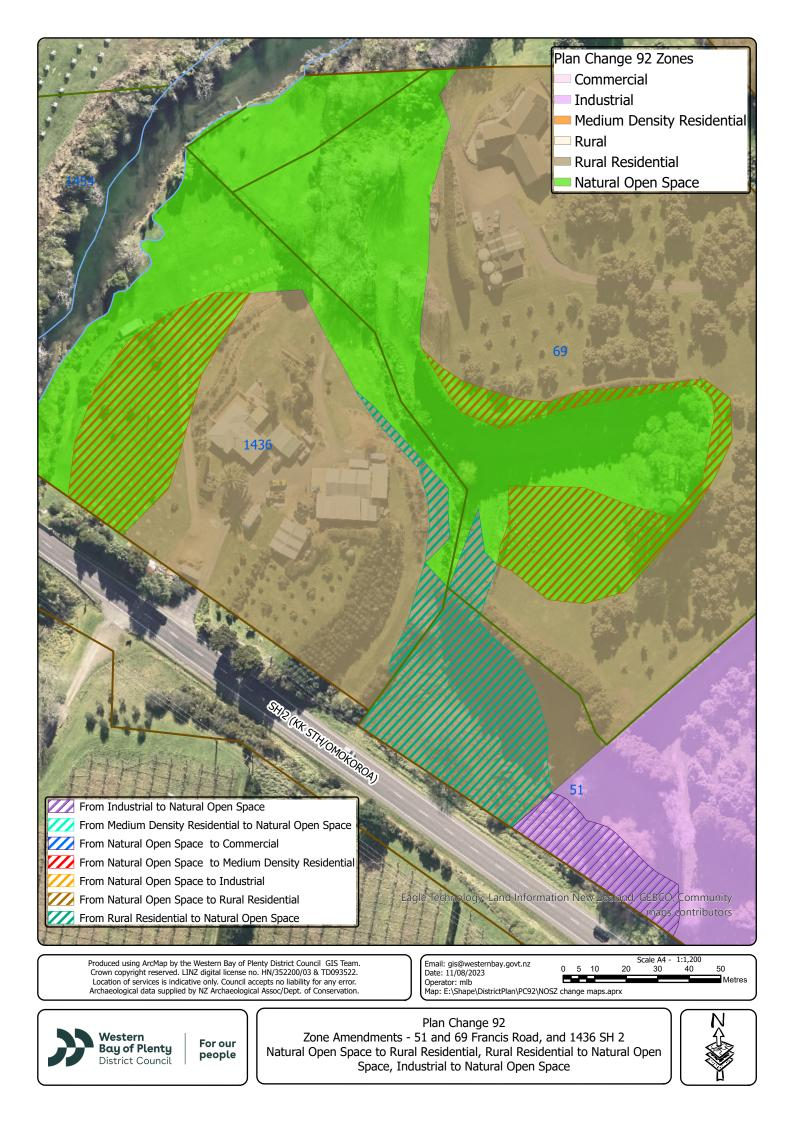
**42A** 

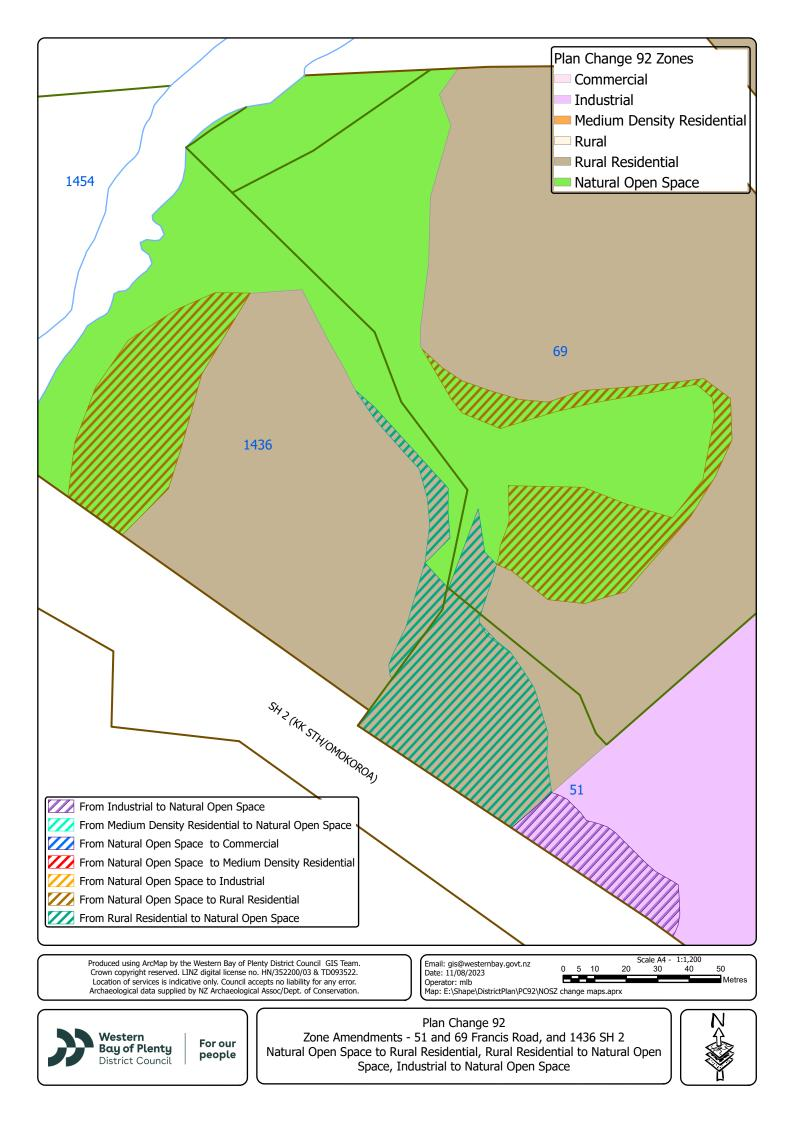
maps contributors



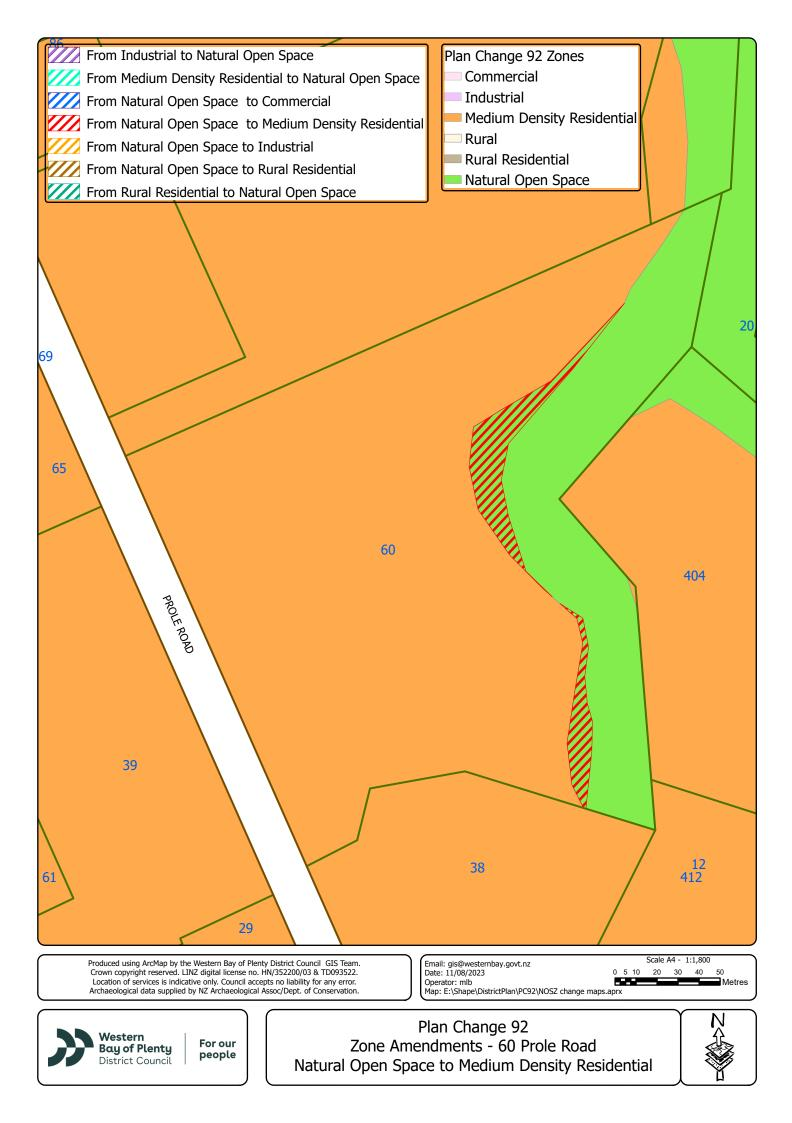


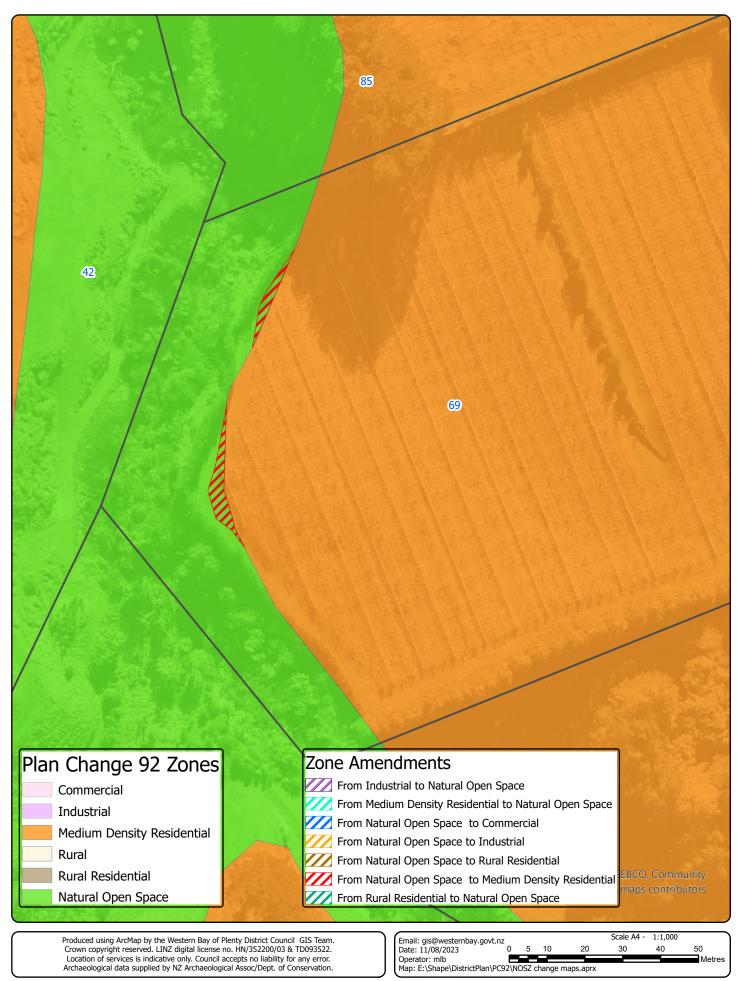








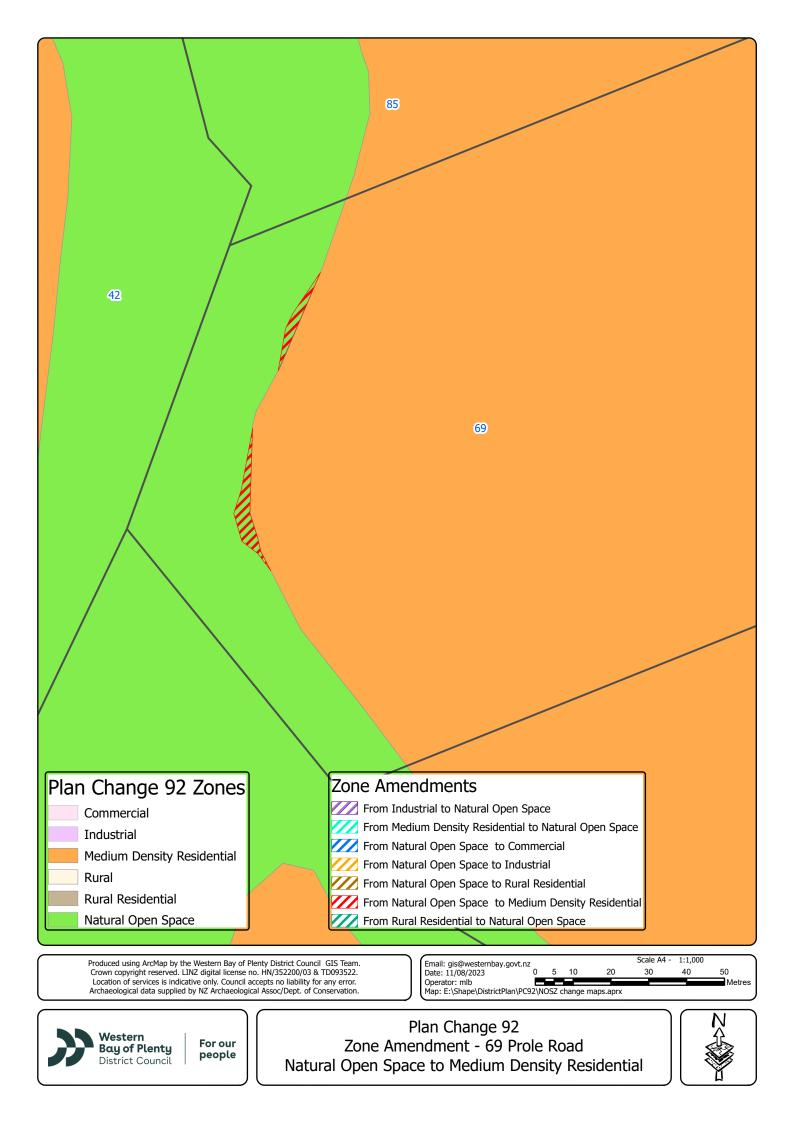






Plan Change 92 Zone Amendment - 69 Prole Road Natural Open Space to Medium Density Residential









For our people Plan Change 92 Zone Amendment - 404 Ōmokoroa Road Natural Open Space to Commercial



