

REPRESENTATION





Participation in a range of COMMUNITY ORGANISATIONS, BOARDS & CO-GOVERNANCE STRUCTURES

within the Western Bay of Plenty District

PLANNING FOR THE FUTURE

PLANNING FOR THE FUTURE

Council maintains and develops strategic plans, policies and bylaws to support the health, safety and general wellbeing of communities. This involves responding to legislative changes, updating and developing new strategies, monitoring the impact of growth and development in our District, and working with key stakeholders and other agencies to plan for our future.

SMARTGROWTH - AN OVERVIEW

SmartGrowth is the growth management strategy for the western Bay of Plenty sub-region, including both the Western Bay of Plenty District and Tauranga City. This area has experienced population growth since the 1950s.

TE ARA MUA

Council will be working with the Partnership Forum to implement Te Ara Mua - the pathway forward. Te Ara Mua provides Ngā Whetu, a framework for identifying issues of significance to Māori in line with the Treaty of Waitangi principles that have been adopted by Council, and the clear statutory obligations Council has to Māori. The Plan also outlines Ngā Kaihoe, an annual work programme for the Partnership Forum to drive actions that address issues of significance.

WHAT WE PROVIDE

PLANNING FOR THE FUTURE INCLUDES:








COMMUNITY BUILDING

WHAT WE PROVIDE

SERVICE DELIVERY CONTRACTS



LIBRARIES AND SERVICE CENTRE


WHAT WE PROVIDE



ONE
HEAD OFFICE
with service centre



FOUR
LIBRARIES
and service centres



104,150

ITEMS HELD IN THE FOUR LIBRARIES





9,106

PEOPLE ATTENDED **545** EVENTS

from 1 July 2017 - 30 June 2018 at our school holiday, weekly programmes, interactive school programmes



INFORMATION AND ASSISTANCE TO

10,007

INTERNATIONAL AND LOCAL VISITORS

from 1 July 2017 - 30 June 2018 at our visitor centres Katikati and Te Puke



Funding to support

KATIKATI COMMUNITY CENTRE AND TAURANGA CITIZENS' ADVICE BUREAU

SCHOOL HOLIDAY EVENTS, WEEKLY PROGRAMMES, INTERACTIVE SCHOOL PROGRAMMES

281,514

PEOPLE VISITED WESTERN BAY COUNCIL'S LIBRARIES AND SERVICE CENTRES

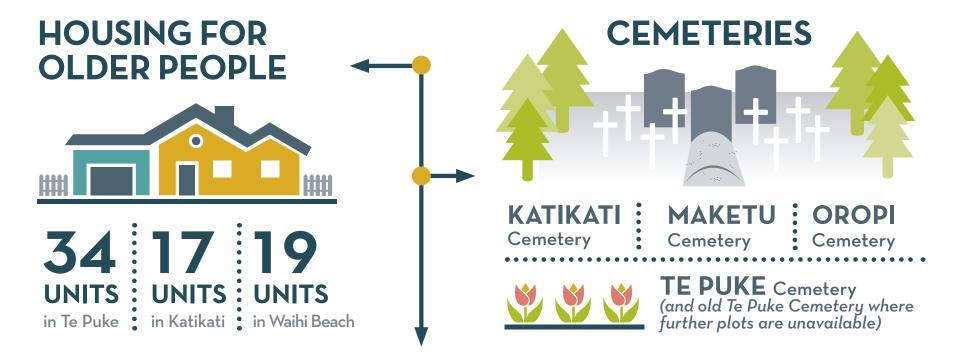
from 1 July 2017 - 30 June 2018



89,012 SESSIONS OF FREE WIFI during 1 July 2017 - 30 June 2018

COMMUNITY FACILITIES

WHAT WE PROVIDE



HELP SUPPORT COMMUNITY HALLS

KAIMAI HALL
KATIKATI WAR MEMORIAL HALL
OHAUITI HALL
OMANAWA HALL
OMOKOROA SETTLERS HALL
OROPI HALL

PAHOIA COMMUNITY HALL
PAENGAROA HALL
PUKEHINA BEACH COMMUNITY CENTRE
PYES PA HALL
TE PUKE WAR MEMORIAL HALL
& Settlers Lounge & Pioneer Room

TE PUNA COMMUNITY CENTRE
TE PUNA WAR MEMORIAL HALL
(Land purchased and construction
planning underway)
TE RANGA HALL
WAIHI BEACH COMMUNITY CENTRE
WHAKAMARAMA HALL

CIVIL DEFENCE AND EMERGENCY MANAGEMENT

WHAT WE PROVIDE

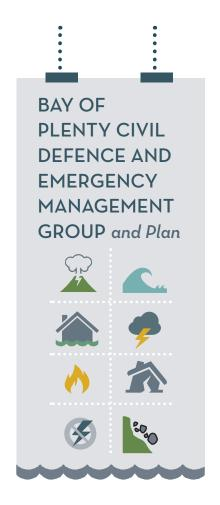












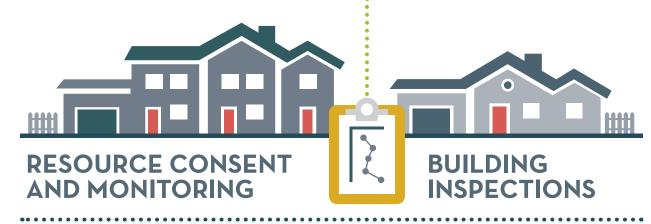
RECREATION AND LEISURE

WHAT WE PROVIDE



REGULATORY SERVICES

WHAT WE PROVIDE









BUILDING CONSENT PROCESSING



FOOD PREMISES
INSPECTION
LICENSING FOOD AND LIQUOR

NOISE CONTROL





ANIMAL CONTROL OFFICERS



TRANSPORTATION

WHAT WE PROVIDE

1055.5 KILOMETRES of network connections to state highways

Sealed roads:

878.4 KILOMETRES

UnSealed roads:

177.1 KILOMETRES

Urban roads:

158.6 KILOMETRES

Rural roads:

896.2 KILOMETRES

139 BRIDGES

39 CULVERTS greater than 1.4m diameter 163.9
HARD SURFACED FOOTPATHS

0.8 KILOMETERS
METALLED SURFACED FOOTPATHS



6,180 ROAD SIGNS

WATER SUPPLY

WHAT WE PROVIDE



Water reticulation operated in three supply zones:

26 BOOSTER PUMP STATIONS

9 BORE FIELDS

10 WATER TREATMENT PLANTS

• WESTERN •
• Waihi Beach, Katikati
• CENTRAL •
• Omokoroa, Te Puna
• EASTERN •
• Te Puke, Maketu,
• Pukehina Beach,
• Paengaroa



DISTRICT-WIDE WATER METERING

completed 2018

All connections to Council's water supply are metered.



SURFACE SUPPLY RE (Bush Dam)

APPROXIMATELY

690 KILOMETRES of water mains

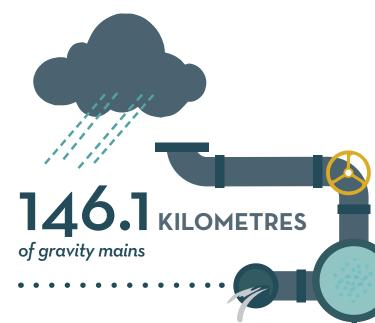


15,600 out of 17,200

water main fronting properties are connected to Council's water supply

STORMWATER

WHAT WE PROVIDE



2,952 MANHOLES

15 SOAKHOLES

of open drains

688 UTILITIES CATCHPITS

NATURAL ENVIRONMENT

WHAT WE PROVIDE



Support for ENVIRONMENTAL SERVICE DELIVERY PROVIDERS

FENCING SUBSIDIES (protected bush lots)



COMMUNITY GROUP SUPPORT

LIAISON WITH THE REGIONAL COUNCIL AND PARTNERS

with a focus on environmental issues

WASTEWATER

WHAT WE PROVIDE

MAKETU 37.8 KILOMETRES of pipes

522
HOUSEHOLD PUMPS

BOOSTER PUMPS

- treatment plant with two sequential batch reactor tanks and emergency pond
- discharge to land via subsurface drip irrigation

OMOKOROA
84.6 KILOMETRES

(includes Te Puna) of pipes

16

PUMP STATIONS

 sewage is pumped to the Tauranga City Chapel Street plant for treatment ONGARE POINT

2.3

KILOMETRES

52
HOUSEHOLD
PUMPS

TE PUKE 73.8 KILOMETRES

of pipes

PUMP STATIONS

 treatment plant with a sequentially activated sludge system, ultraviolet disinfection and wetland KATIKATI

74.9
KILOMETRES

of pipes

14
PUMP STATIONS

 treatment plant with aerated lagoons, ultraviolet disinfection and wetland **WAIHI BEACH**

8.08

KILOMETRES of pipes

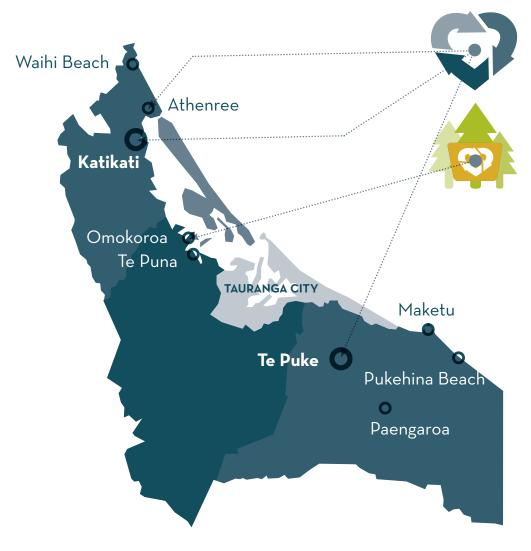
23 PUMP STATIONS

 treatment plant with aerated lagoons, ultraviolet disinfection and wetland



SOLID WASTE

WHAT WE PROVIDE



RECYCLING & GREENWASTE CENTRES

Katikati, Te Puke, Athenree

GREENWASTE DROP-OFF

Omokoroa



ONGOING MONITORING OF

CLOSED & CAPPED LANDFILLS

Athenree, Te Puke, Waihi Beach

MONITOR

ILLEGAL DUMPING (FLY-DUMPING)

across our District